
# GRAND RIVER GREENWAY

Catherine Zietse, Downtown Grand Rapids Inc.

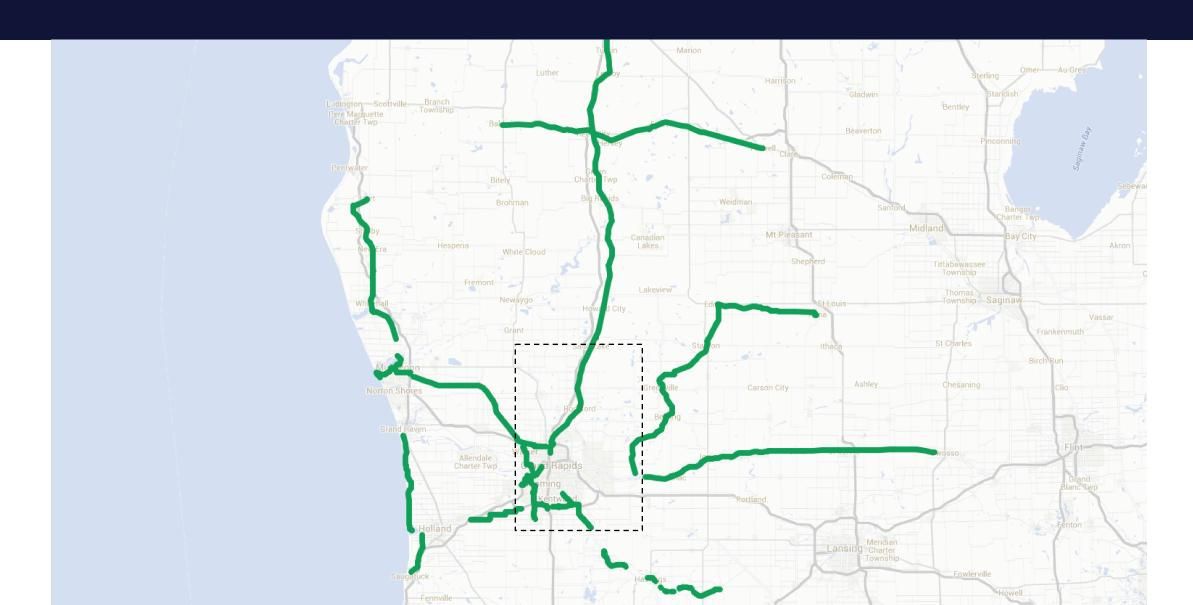
Josh Spencer, Kent County



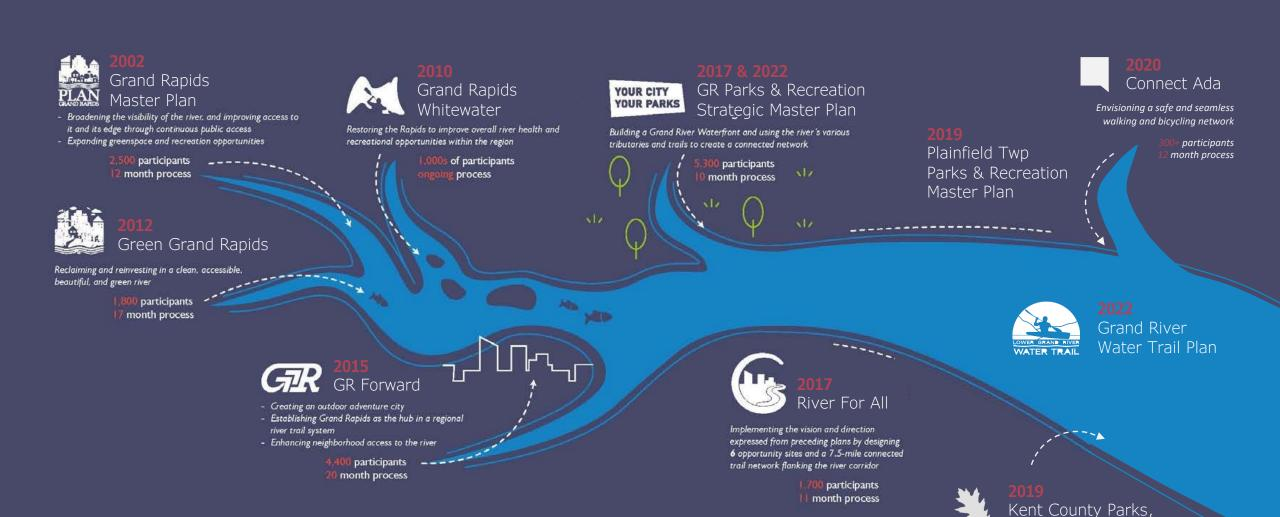




## REGIONAL CONTEXT



## PLANNING CONTEXT



Trails & Natural Areas Master Plan

## A COMMON VISION

### **Shared Mission**

- Connect People & Place
- Deliver Exceptional Experiences (Quality of Life)
- Expand Opportunities for All

## **Key Principles**

- Engagement
- Equity
- Collaboration

- Opportunity
- Sustainability



## A MULTI-BENEFIT INITIATIVE

#### MANY OUTCOMES VALUED BY A DIVERSE CONSTITUENCY

### Exceptional Experiences

- Dynamic & Passive Spaces
- Recreation (Sport, Culture, etc.)

### Civic Well-Being

- Common Gathering Place
- Civic Pride/Identity
- Belonging & Social Cohesion
- Generational Legacy

### Connectivity

- Public Spaces
- Neighborhoods & Communities
- Institutions
- Employment Centers

### Educational Opportunity

### Economic Growth & Opportunity

- Jobs (short- and long-term)
- New Business (retail, entertainment, etc.)
- Tourism
- Talent Attraction
- Real Estate Development (Housing, etc.)
- Positive Fiscal Impacts

### Environmental Leadership

- Ecological Restoration & H2O Quality
- Enhance Flood Management

### Healthy Lifestyles

- Exercise
- Active Transportation
- Mental & Physical Well-Being
- People of All Ages/Abilities

## PARTNERS & PARALLEL EFFORTS

#### In-River Improvements











### Riverfront public spaces





### Workforce development













## **GRAND RIVER GREENWAY**

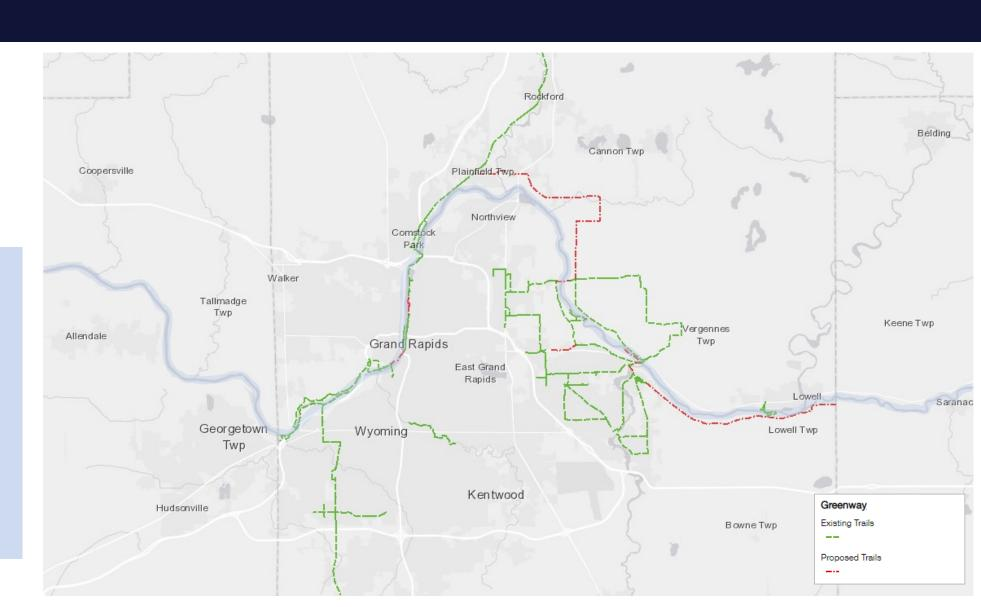
30+ Projects \$300+ Million

#### **IMPACT**

30 miles of new trail

3,500+ acres of riverfront greenspace

100,000+ residents within 1 mile of the Grand River



## **GREENWAY PROJECT INVENTORY**

## 2023-2026: Establishing a "Backbone" Trail

### **Key Considerations**

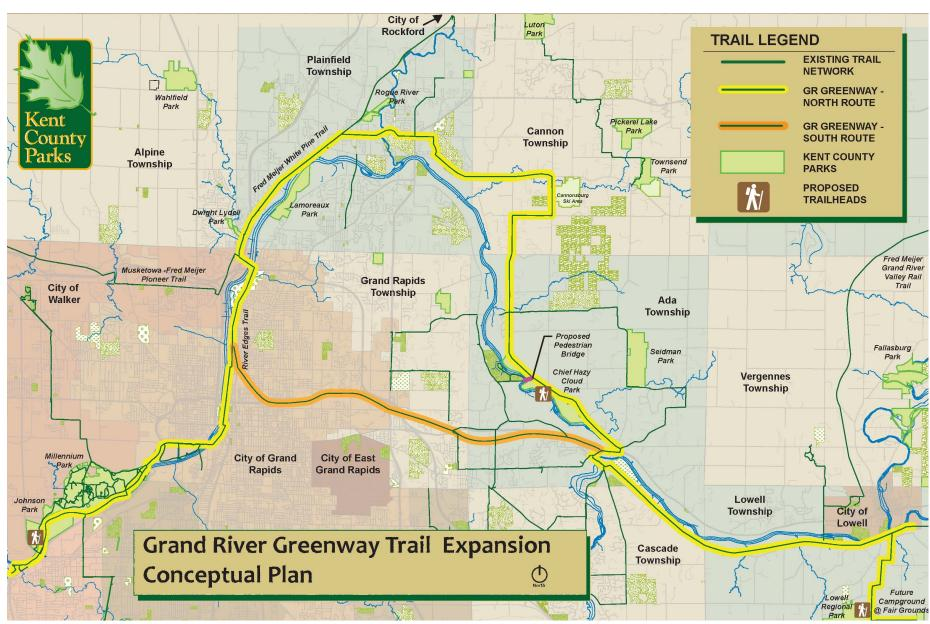
- Project recommended in a Community Plan
  - Common vision
  - Inclusive community process
- Diversity of funding partners
- Capacity for maintenance & sustainability
- Potential to catalyze other projects & neighborhood connections
- Readiness & compliance with ARPA guidelines

### **Values**

- Public Safety
- Improved Community Health
- Impact on Underserved Communities
  - Eliminate disparity/gaps
- Expand Access to Outdoors
- Expand Recreational Opportunity
- Boost Tourism / Economic Impact

## **2023 Project Highlight: GR to Lowell (Northern Route)**

Project Lead: Kent County



### 2023 Project Highlight: Grand River Edges Trail, Leonard St. to Ann St.

Project Lead: City of Grand Rapids + West Michigan Trails

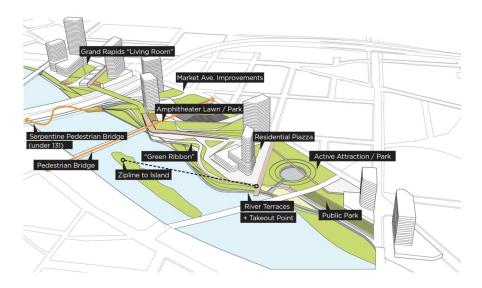


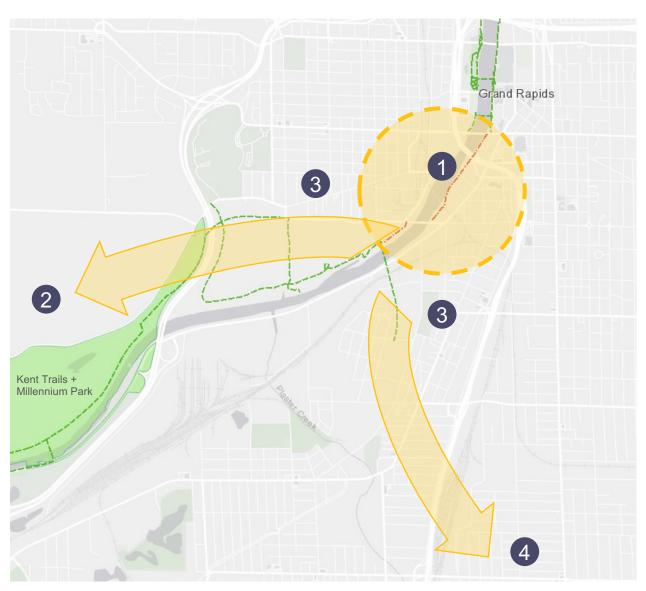




### **Priority Planning Area: South Greenway Connections**

- 1. Coordination with upcoming development south of Fulton Street
- 2. Strengthen connection to Kent Trails
- 3. On-street/Off-street connections
- 4. Expand neighborhood connections to south and east





## PARTNERSHIP OPPORTUNITIES

Equitable Economic Development | Environmental Stewardship | Activation & Programming | Design & Planning





































